



### TEXAS HISTORICAL COMMISSION REAL MARKS TRUME BOX FYORES A Suggested Framework for County-Wide Cemetery Preservation

## IDENTIFICATION

- Foundation for any type of preservation plan
- Produces information useful to planning agencies
- Emphasizes a county-wide approach
- Stimulates public awareness
   Aligns with CHC's statutory assignments (Local Gov't Code Chapter 318)



### IDENTIFY: Suggested Activities

# CHCs know how many cemeteries exist in the county and where they are located.

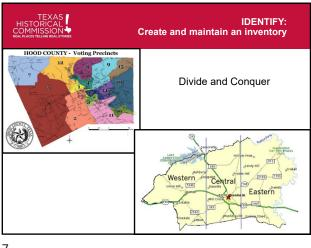
- Maintain an inventory of known cemeteries.
- Review and update this inventory regularly.
- Review the THC Historic Sites Atlas to ensure accuracy and completeness.
- File an Existence of Cemetery Form or Notice of Unverified Cemetery and add the cemetery to the county inventory of cemeteries, as appropriate.
- Share locational data with local planning offices and mapping departments.

4


TEXAS HISTORICAL COMMISSION

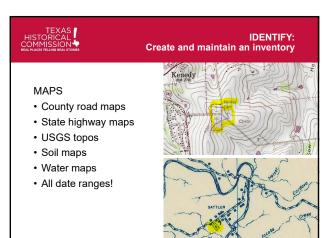










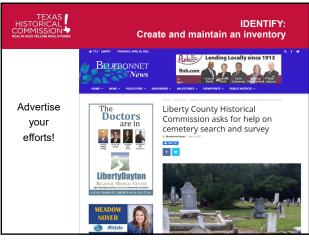



	IDENTIFY: Create and maintain an inventory
<ul> <li>Funeral homes and monument makers (especially retired workers)</li> </ul>	7) <sup>11</sup> CERTHICATE AND RECORD OF DEATH The set of the s
<ul> <li>Death records and obituaries</li> </ul>	A (Last & demandand (D) (Last & demanda
Church records	1 and and 2 of the Charact Attained
His remains were inter Honey Creek conserving old home, where he ha long, with appropriate conducted by Elds. Wa ham and J. J. Moore. His Friend and Jas. W. M	near his d lived so services, rren Gra- Brother,

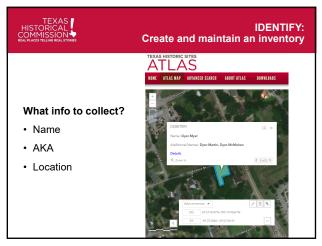














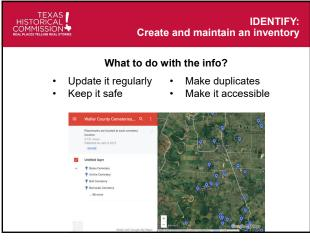


# How to collect the info?

- Consider your group's skills and abilities
- Electronic: spreadsheets, databases, GIS
   Paper-based and
- Paper-based and hybrids



16



17

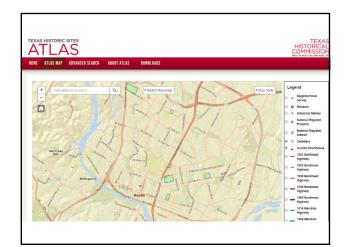
# DENTIFY: DENTIFY: Share locations with planning & mapping depts. Municipal, County GIS Departments County Appraisal Districts (parcel maps) Subdivision Plat Review Board Road and Bridge Departments Water Improvement Districts Municipal Utility Districts Planning and Zoning

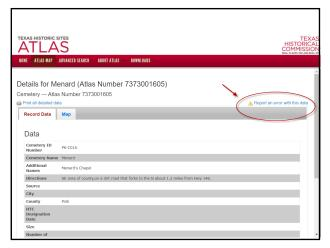
- Planning and Zoning
  9-1-1 Addressing
- Others



TEXAS HISTORICAL COMMISSION Review Atlas to ensure accuracy & completeness				
TEXAS HISTORIC SITES				
HOME ATLAS MAP - ADVANCED SEARCH +	ABOUT ATLAS DOWNLOADS			
Site Name County Keyword	Designation Historical Markers			
Words or phrase to search for: Scope of search: Statewide	https://atlas.thc.texas.gov			
<ul> <li>○ County </li> <li>✓</li> <li>✓ Courthouses</li> <li>✓ National Register Properties</li> </ul>	<ul> <li>15,000+ cemeteries in our database</li> <li>About 12,500 are mapped in the Atlas</li> </ul>			
☑ State Antiquities Landmark (Archite Only) ☑ Historical Markers	**See handout for details on how to use			
☑ Cemeteries ☑ Museums	the Atlas**			

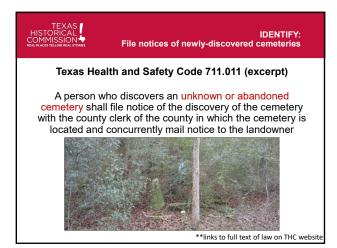














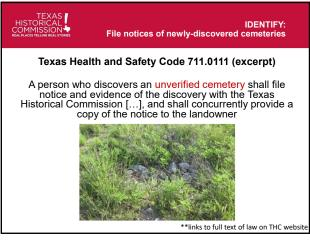
23



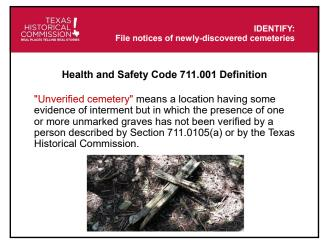
"Unknown cemetery" means an abandoned cemetery evidenced by the presence of marked or unmarked graves that does not appear on a map or in deed records.









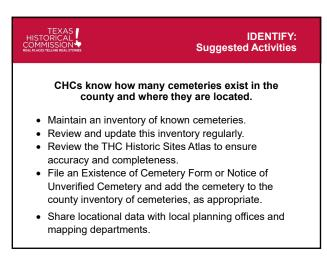


### TEXAS HISTORICAL COMMISSION File notices of newly-discovered cemeteries

- Detailed instructions and samples on THC website (must use THC form)
- Notify THC
- Notify the landowner (CAD)
- Include evidence
- Landowner can respond to THC
- THC evaluates and takes action depending on whether a cemetery's existence is verified or not



28



29

